BULLDOZING OF BUSHLAND NEARLY TRIPLES AROUND MOREE AND COLLARENEBRI AFTER SAFEGUARDS REPEALED IN NSW



Nature Conservation Council



The Nature Conservation Council is a movement of passionate people who want nature in NSW to thrive. We represent more than 160 organisations and thousands of people who share this vision. Together, we are a powerful voice for nature.

WWF has a long and proud history. We've been a leading voice for nature for more than half a century, working in 100 countries on six continents with the help of over five million supporters. WWF partners with governments, businesses, communities and individuals to address a range of pressing environmental issues. Our work is founded on science, our reach is international and our mission is exact – to create a world where people live and prosper in harmony with nature.

Reproduction of this publication for educational or other non-commercial purposes is authorised without prior written permission from the copyright holder provided the source is acknowledged. Reproduction for sale or other commercial purposes is prohibited without prior written consent.

Citation: WWF-Australia and Nature Conservation Council of NSW (2018).

In the spirit of respecting and strengthening partnerships with Australia's First Peoples, we acknowledge the spiritual, social, cultural and economic importance of lands and waters to Aboriginal peoples. We offer our appreciation and respect for the First Peoples' continued connection to and responsibility for land and water in this country, and pay our respects to First Nations Peoples and their Elders past and present who hold the authority, memories, knowledge and traditions of living Aboriginal cultures.

Available from:

Nature Conservation Council of NSW 14/338 Pitt Street, Sydney

Phone: 02 9516 1488 Email: ncc@nature.org.au

Website: www.nature.org.au

Copyright: © 2018 WWF-Australia and Nature Conservation Council of NSW

CONTENTS

Background	2
Key findings	2
Comparison with Statewide Land & Tree Study (SLATS)	4
Impact on native animals and plants	4
Examples of species losing habitat to clearing	6
Koala	6
Border Thick-tailed Gecko	7
Appendix 1	8
Appendix 2	11
Appendix 3	12

BACKGROUND

This report examines changes in the rate and extent of land clearing in north-central NSW following the repeal of the *Native Vegetation Act 2003* and the introduction of the *Biodiversity Conservation Act 2017* and amendments to the *Local Land Services Act 2013*. The National Carbon Accounting System Forest Cover layer for early 2016 shows that only 6% of the study area had forest remaining while an additional 11% was in sparse woodlands (Fig 1).

Instances of clearing were detected by systematically comparing satellite images of a 22,173km² study area around Moree and Collarenebri in northern NSW (Fig. 1). This area was chosen for analysis because it has historically had high clearing rates.

We obtained and compared three satellite images from mid-2016, mid-2017 and mid-2018. The pictures

KEY FINDINGS

SUMMARY

- Forest and woodland cleared (fully and partly) in the study area almost tripled in one year following repeal of the NSW Native Vegetation Act – 8,194 ha in 2017-18 compared with 2,845 ha in 2016-17. (See Table 1.)
- 5,246 ha of Koala habitat was destroyed 14 ha per day in 2017-18.
- 6,942 ha of Painted Honeyeater habitat was destroyed – 19 ha per day in 2017-18.
- Habitat for 247 native species may have been destroyed, including habitat for nine species of National Environmental Significance and two endangered species – the Australian Painted Snipe and Mackay's Burrowing Skink. (See Table 2.)

Rates of bulldozing of native bushland have almost tripled in just one year in this area, with areas fully or partly cleared exceeding 8,000 ha in the past year (Table 1). The repeal of the *Native Vegetation Act of NSW* in August 2017 is likely to be the major reason behind the dramatic surge in forest and woodland destruction in this area. Most of the clearing in the north-central region studied occurred northwest of Walgett around Collarenebri (Fig. 1), where more native vegetation remains than around Moree. were taken by the European Space Agency's Sentinel-2 satellite. The three images chosen for analysis were the closest to mid-year because of minimal cloud cover. This enabled us to estimate clearing rates for 2016-17 and 2017-18.¹

The areas detected as cleared were classified by intensity of clearing (See Appendix 1 for examples):

- fully cleared (few if any trees left behind),
- partly cleared (e.g., only strips of bushland or scattered trees left), or
- paddock tree clearing (only scattered paddock trees were present and these have been wholly or partly removed).

The study excludes clearing of any type on land uses other than those with relatively natural environments according to the NSW land use map for 2014.²

The satellite images revealed many areas where most or all scattered paddock trees were removed (See Appendix 1, Fig. A1.3 for examples). The total area of paddocks affected was 7,892 ha for the entire study period. However, this area is not a reliable statistic because 'paddock tree densities' and 'extent removed' can vary widely. Also, paddock trees may occur as isolated trees in cultivated fields, and it would be misleading to include the cultivated areas in the areas cleared.

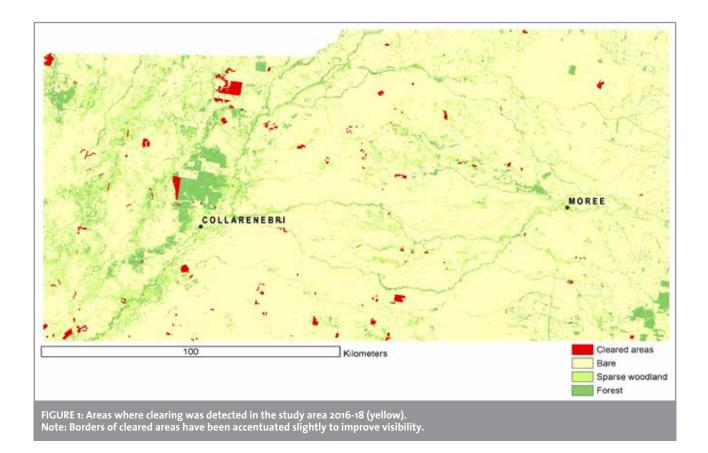
RATES OF CLEARING, 2016-17 AND 2017-18

2010-17	2017-18	Change
1,317ha	2,742ha	X 2.1
1,528ha	5,452ha	x 3.6
2,845ha	8,194ha	x 2.8
	1,528ha	1,317ha 2,742ha 1,528ha 5,452ha

TABLE 1: Rates of clearing (hectares per annum³) and percentage change in rates for full and part clearing in the periods 2016-17 and 2017-18. (See Appendix 1 for examples of different intensities).

1. Image dates for Collarenebri were 21 August 2016, 8 May 2017, and 13 April 2018. Image dates for Moree were 21 August 2016, 8 May 2017, and 28 April 2018. Collarenebri area was captured by the Sentinel 2 scene T55JFH and Moree by T55JGH. Sentinel imagery has a 10m resolution. That is, one pixel of the image represents an area on the earth surface of approximately 10m x 10m. Images were searched exhaustively in a grid pattern comparing one image with the next to detect changes in land cover. Polygons were drawn around detected instances of forest loss and classified as to whether fully, partly or paddock tree cleared. All detections were independently checked. Areas of polygons were calculated in the GDA MGA55 projection in ArcGIS 10.4 and summed by epoch of change and type of clearing observed. Finally, areas observed cleared were extrapolated to annual rates of clearing. 2. These were the primary uses *Conservation and Natural Environments* and *Production from Relatively Natural Environments*. Also *6.5.0 Marsh or wetland* was included as this could also be vegetated.

3. Annual rates of clearing were estimated by dividing the areas of polygons drawn around the cleared area by the number of days between the two images used to detect the changes, and then multiplying by 365 days.



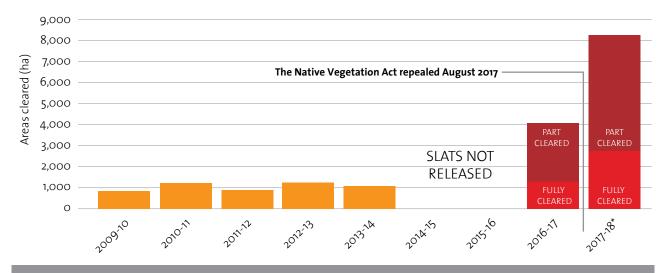


FIGURE 2: Areas cleared per annum in the study area according to NSW SLATS from 2009 to 2014 and fully or partly cleared according to this analysis for 2016-18, as per Table 1.

COMPARISON WITH STATEWIDE LAND & TREE STUDY (SLATS)

Clearing in the study area (excluding natural change, fire and plantation harvest) has hovered around 1000 ha annually from 2009 to 2014 (Fig. 2). No SLATS data have been released by the NSW government after 2014. Areas detected as fully cleared showed a major step up in 2017-18 relative to both 2016-17 and the earlier SLATS period (Fig. 2). Areas fully or partly cleared in 2016-17 and 2017-18 were both much greater than those reported by SLATS for the 2009-14 period (Fig. 2). There is some concern that the SLATS areas cleared (Fig. 2) significantly underestimate the actual areas cleared. Statewide, clearing as reported by the National Carbon Accounting System consistently exceeds clearing estimated by SLATS by a large margin (Appendix 2). If this is true also of the study area, then the increases in clearing observed in this study will be less dramatic that those shown in Table 2.

IMPACT ON NATIVE ANIMALS AND PLANTS

Clearing in the study area has destroyed bushland that is known to be, or likely to be, habitat for nine species of national environmental significance, two of which are endangered (Table 2). Despite this, there are no relevant referrals under the Commonwealth *Environment Protection and Biodiversity Conservation Act* 1999 for any of this habitat destruction.⁴

Another 124 native vertebrate species and 114 native plant species have been found in the study area (Appendix 3). However, records of occurrence are necessarily very incomplete and do not give a good representation of actual habitats. Any of these species could have been directly killed or harmed by the clearing in the study area over the 2016-18 period.

4. Selecting all referrals that might involve vegetation clearing in the study area from 2011 to March 2018 and overlaying on areas observed cleared. Referrals downloaded from http://www.environment.gov.au/fed/catalog/ search/resource/details.page?uuid=%7BC65F30AC-CD38-4EC6-BD62-2A0D37C661EE%7D

Name	Status	Ecology	2016-17 Habitat destroyed⁵	2017-18 Habitat destroyed	Increase in rate of clearing
Koala	Vulnerable (EPBCA & NSW)	Unique tree-dwelling marsupial with a fragmented and declining distribution across NSW. Found only in woodlands and forests with preferred eucalypt food species. Threatened by tree clearing and fragmentation, and consequent stress, disease, car strikes, and dog attacks.	1,637 ha	5,246 ha	X 2.2
Corben's Long- eared Bat	Vulnerable (EPBCA & NSW)	Widespread but rare in woodlands and mallee of NSW. Roosts in tree hollows, crevices, and under loose bark. Threatened by woodland clearing, loss of hollow-bearing trees, and burning.	12 ha	287 ha	x 23
Painted Honeyeater	Vulnerable (EPBCA & NSW)	Low-density in grassy woodlands, feeding on eucalypt, mistletoe nectar, and insects. Threatened by tree clearing, especially old-growth, and livestock grazing.	1,918 ha	6,942 ha	x 2.6
Australian Painted Snipe	Endangered (EPBCA & NSW)	Rare nocturnal ground-nesting wader feeding on invertebrates in shallow inland waterways. Nests on the ground. Threatened by clearing of wetlands and stream margins, predation by cats and foxes.	70 ha	42 ha	x -0.4
Mackay's Burrowing Skink	Vulnerable (EPBCA) Endangered (NSW)	Patch occurrence in grassy eucalypt woodland of northwest NSW. Burrows in soil or shelters under logs and leaf litter. Threatened by tree-clearing and livestock grazing.	49 ha	257 ha	x 4.2
Border Thick- tailed Gecko	Vulnerable (EPBCA & NSW)	Nocturnal insect eater only found in tablelands and slopes of NSW-Qld borderlands. Threatened by tree-clearing, grazing livestock, cats and foxes.	o ha	157 ha	Increase
Slender Darling Pea	Vulnerable (EPBCA & NSW)	Grassy woodland herb threatened by tree clearing and livestock grazing.	233 ha	1,689 ha	x 6.3
Ooline	Vulnerable (EPBCA & NSW)	Dry rainforest tree only in eucalypt and cypress inland forests and woodlands of western uplands of NSW and Qld. Only 1200 ha of known habitat remains. Threatened by land clearing, fire, and livestock grazing.	20 ha	91 ha	x 3.6

TABLE 2: Threatened species occurring in the study area that lost habitat to full or partial clearing over the study period 2016-18 (excluding areas of paddock-tree clearing).⁶

5. Areas of known-to-occur or likely-to-occur habitat as mapped in the Australian Government *Species of National Environmental Significance* database (Jan 2016 release) that were fully or partly cleared in the study period in the study area.

6. Only threatened species under the EPBC Act are shown that have actual occurrence records in the study area according to the *Atlas of Living Australia*. Threatened species with just predicted habitat in the study area but no occurrence records are excluded from the table. Status taken from http://www.environment.nsw.gov.au/threatenedspeciesapp/

EXAMPLES OF SPECIES LOSING HABITAT TO CLEARING⁷

KOALA (PHASCOLARCTOS CINEREUS), VULNERABLE

The Koala is a tree-dwelling, folivorous marsupial unique to Australia, and the most-loved and iconic of Australian wild animals. Koalas spend much of their lives in their eucalypt food trees where they sleep through the day and spend a few hours consuming leaves during the evening. Koalas are expert climbers and usually only descend from the canopy to locate new host trees or to disperse. Koalas are often very particular about their host tree species and are frequently reluctant to switch between eucalypt hosts. This can make the translocation of koala from one habitat to another difficult.

Koalas breed from spring to early summer, during which time males emit loud, distinctive territorial bellows. Females bear a single joey that lives in the pouch for its first six months. The joey lives with its mother until it is 12 months old, often riding on her back.

Koalas in NSW and Queensland are listed as vulnerable to extinction under national and state laws. They are threatened by destruction of food and shelter trees and forest fragmentation, which exposes koalas to higher mortalities from vehicle strike, dog attacks, stress, and disease. In NSW, Koalas are widespread, but with a very fragmented distribution and declining numbers. Many populations are effectively isolated from one another.

The Koala lost nearly 4000 ha of known-to-occur habitat to clearing in the study area over the period of study, more than any other threatened species.

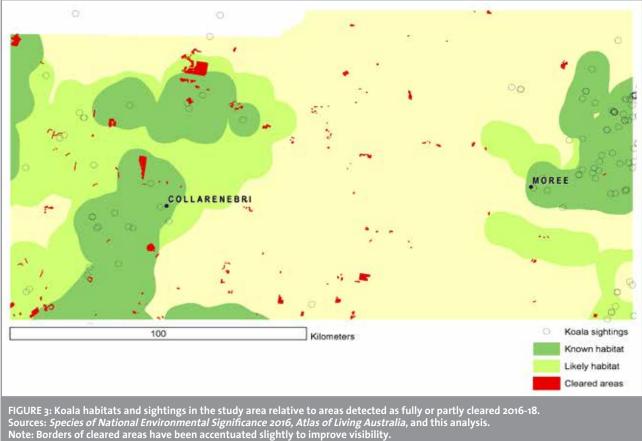
Clearing of known Koala habitat nearly doubled over the study period. About 6900 ha of known-tooccur or likely-to-occur Koala habitat was cleared in this region over the two years of the study period, primarily around Collarenebri (Table 2, Fig. 3).

The extensive clearing of paddock trees observed in this study (although only tentatively quantified) is nonetheless detrimental for Koalas. In one NSW study, 10% of Koalas observed were found in isolated paddock trees⁸ and GPS tracking published in another study showed Koalas using paddock trees as stepping stones to cross cleared areas to reach remnant habitat.⁹

7. Sources: Menkhorst, P. & Knight, F. 2001. *A Field Guide to the Mammals of Australia*. Oxford University Press: Melbourne Simpson, K. & Day, N. 1996. *Field Guide to the Birds of Australia*. Viking: Ringwood, Victoria Wilson, S. & Swan, G. 2010. *Complete Guide to Reptiles of Australia*. New Holland Publishers Australia: Sydney http://www.environment.nsw.gov.au/threatenedspeciesapp/; https://biodiversity.org.au/afd/taxa/; https://www. dpi.nsw.gov.au/fishing/species-protection/conservation/what-current/vulnerable-species/

8. Koala Habitat & Population Assessment for the Lismore Local Government Area, Final Report to Lismore City Council, Biolink Ecological Consultants, September 2017.

9. Lunney, D., Crowther, M., Wallis, I., Foley, W. J., Lemon, J., Wheeler, R., Madani, G., Orscheg, C., Griffith, J. E., Krockenberger, M., Retamales, M., and Stalenberg, E. (2012b). Koalas and climate change: a case study on the Liverpool Plains, north-west New South Wales. In *Wildlife and Climate Change: Towards Robust Conservation Strategies for Australian Fauna*. (Eds D. Lunney and P. Hutchings.) pp. 150–168. (Royal Zoological Society of NSW: Sydney.)



BORDER THICK-TAILED GECKO (UVIDICOLUS SPHYRURUS), VULNERABLE

The Border Thick-tailed Gecko is an attractive small, fawn-coloured lizard flecked with brown-and-black markings and fine white dots. Border Thick-tailed Geckos have fat, rectangular tails that feature two pale cream bands and a narrow pointed tip.

Their tails are used as fat storage organs and for selfdefence. When threatened, the geckos will suddenly and synchronously lift their head and tail (or just their tail) to surprise and deter predators. The tail may also function as a "head-mimic". If attacked, the predator may bite or grab the tail, rather than the head, resulting in a surviving gecko sustaining a less serious injury.

Border Thick-tailed Geckos live in the rocky understorey of woodlands and open forests. They are highly active at night and forage among stones, logs, and leaf-litter for invertebrates and other, smaller lizards.

The Border Thick-tailed Gecko is highly restricted in its distribution. In NSW the species only occurs on the tablelands and slopes of northern NSW. No accurate estimate of its population size exist. Much of its narrow range of habitat has been destroyed or degraded.



The species is listed as vulnerable under national law due to land clearing, predation by cats and foxes, habitat fragmentation, weed infestation, and livestock grazing.

Over 150 ha of known-to-occur or likely-to-occur habitat was cleared in the study area over the nearly two years of the study (Table 2). Considering the restricted range of this species, this is a major loss.

APPENDIX 1: SAMPLE IMAGERY OF AREAS CLEARED



FIGURE A1.1: Example of clearing classified as "fully cleared" 2017-18, showing intact woodland prior to clearing (top) and after clearing (bottom). All images are false colour infrared to contrast tree cover (dark green) with bare ground (various shades of tan and purple).



FIGURE A1.2: Clearing classified as "partly cleared" 2017-18, showing intact woodland prior to clearing (top) and after clearing following a strip pattern (bottom).

DARK LINES SHOW MACHINERY TRACKS WHERE VEGETATION HAS BEEN CLEARED

SCATTERED TREES HAVE BEEN LEFT BEHIND BETWEEN MACHINERY TRACKS




FIGURE A1.3: Example of clearing classified as "paddock-tree clearing" 2017-18, showing scattered paddock trees prior to clearing (top) and after clearing (bottom). Note: Individual trees can be discerned in the top image. The patch of trees in the middle has also been cleared at the edges. The dark purple patches indicate recently turned soil.

APPENDIX 2: AREAS CLEARED 1990-2016 IN NSW

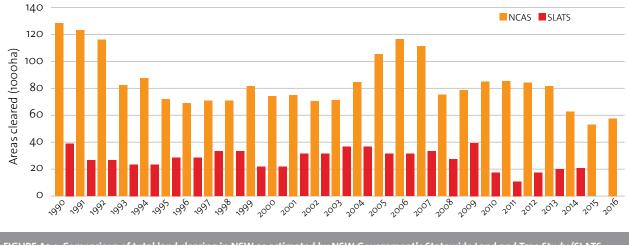


FIGURE A2.1: Comparison of total land clearing in NSW as estimated by NSW Government's Statewide Land and Tree Study (SLATS, excluding fires and plantation harvest) (red bars) and as estimated by the Australian Government's National Carbon Accounting System (NCAS) (orange bars).

APPENDIX 3: NATIVE VERTEBRATE AND PLANT SPECIES WITH RECORDS OF OCCURRENCE IN STUDY AREA

Taxon	Common name	Scientific name	No. records
Mammal	Lesser long-eared bat (EPBCA VU)	Nyctophilus geoffroyi geoffroyi	1
Mammal	Gould's Long-Eared Bat	Nyctophilus gouldi	1
Mammal	Little Broad-Nosed Bat	Scotorepens greyii	2
Mammal	Spotted tail Quoll (EPBCA EN)	Dasyurus maculatus	1
Mammal	Paucident Planigale	Planigale gilesi	1
Mammal	Fat-Tailed Dunnart	Sminthopsis crassicaudata	3
Mammal	Short-Beaked Echidna	Tachyglossus aculeatus	1
Bird	Pacific Black Duck	Anas superciliosa	8
Bird	Grey Teal	Anas gracilis	1
Bird	Hardhead	Aythya australis	1
Bird	Australian Wood Duck	Chenonetta jubata	9
Bird	Australian Owlet-Nightjar	Aegotheles cristatus	5
Bird	Spine-Tailed Swift	Hirundapus caudacutus	3
Bird	White-Necked Heron	Ardea pacifica	2
Bird	Intermediate Egret	Ardea intermedia intermedia	2
Bird	White-Faced Heron	Egretta novaehollandiae	3
Bird	Nankeen Night-Heron	Nycticorax caledonicus	1
Bird	Australian White Ibis	Threskiornis molucca	1
Bird	Straw-Necked Ibis	Threskiornis spinicollis	1
Bird	Diamond Dove	Geopelia cuneata	1
Bird	Bar-Shouldered Dove	Geopelia humeralis	1
Bird	Peaceful Dove	Geopelia striata	6
Bird	Crested Pigeon	Ocyphaps lophotes	22
Bird	Common Bronzewing	Phaps chalcoptera	1
Bird	Kookaburra	Dacelo novaeguineae	4
Bird	Sacred Kingfisher	Todiramphus sanctus	3
Bird	Pallid Cuckoo	Cacomantis pallidus	4
Bird	Horsfield's Bronze-Cuckoo	Chrysococcyx basalis	1
Bird	Brown Goshawk	Accipiter fasciatus	1
Bird	Wedge-Tailed Eagle	Aquila audax	5
Bird	Whistling Kite	Haliastur sphenurus	2
Bird	Australian Hobby	Falco longipennis longipennis	2
Bird	Brown falcon	Falco berigora berigora	9
Bird	Nankeen Kestrel	<i>Falco cenchroides</i>	10
Bird	Dusky Moorhen	Gallinula tenebrosa tenebrosa	1
Bird	Purple Swamphen	Porphyrio porphyrio	12
Bird	Yellow-Rumped Thornbill	Acanthiza chrysorrhoa	7

Taxon	Common name	Scientific name	No. records
Bird	Chestnut-Rumped Thornbill	Acanthiza uropygialis	3
Bird	Yellow thornbill	Acanthiza nana nana	3
Bird	Weebill	Smicrornis brevirostris	4
Bird	Black-faced Woodswallow	Artamus cinereus cinereus	2
Bird	White-Breasted Woodswallow	Artamus leucorynchus	1
Bird	Pied Butcherbird	Cracticus nigrogularis	14
Bird	Australian Magpie	Cracticus tibicen	28
Bird	Grey Butcherbird	Cracticus torquatus	13
Bird	Black-Faced Cuckoo-Shrike	Coracina novaehollandiae	10
Bird	White-Winged Triller	Lalage sueurii	5
Bird	Brown Treecreeper	Climacteris picumnus picumnus	9
Bird	White-Winged Chough	Corcorax melanorhamphos	9
Bird	Apostlebird	Struthidea cinerea	16
Bird	Little Crow	Corvus bennetti	1
Bird	Australian raven	Corvus coronoides coronoides	12
Bird	Plum-Headed Finch	Neochmia modesta	1
Bird	Diamond Firetail	Stagonopleura guttata	1
Bird	Double-Barred Finch	Stizoptera bichenovii	3
Bird	Zebra Finch	Taeniopygia guttata	2
Bird	Welcome Swallow	Hirundo neoxena	5
Bird	Tree Martin	Petrochelidon nigricans	2
Bird	Fairy Martin	Petrochelidon ariel	3
Bird	Variegated fairywren	Malurus lamberti lamberti	4
Bird	Superb Fairy-Wren	Malurus cyaneus	2
Bird	White-Winged Fairy-Wren	Malurus leucopterus leucopterus	5
Bird	Brown Songlark	Cincloramphus cruralis	2
Bird	Rufous Songlark	Cincloramphus mathewsi	1
Bird	Spiny-Cheeked Honeyeater	Acanthagenys rufogularis	7
Bird	Blue-Faced Honeyeater	Entomyzon cyanotis	3
Bird	White-Fronted Chat	Epthianura albifrons	1
Bird	Singing Honeyeater	Gavicalis virescens	1
Bird	Yellow-Throated Miner	Manorina flavigula	24
Bird	Noisy Miner	Manorina melanocephala	11
Bird	Little Friarbird	Philemon citreogularis	8
Bird	Noisy Friarbird	<i>Philemon corniculatus</i>	5
Bird	Striped Honeyeater	Plectorhyncha lanceolata	4
Bird	White-Plumed Honeyeater	Ptilotula penicillata	10
Bird	Magpie-Lark	Grallina cyanoleuca	22
Bird	Restless Flycatcher	Myiagra inquieta	2
Bird	Australian Pipit	Anthus novaeseelandiae	2
Bird	Mistletoebird	Dicaeum hirundinaceum	4
Bird	Crested Bellbird	Oreoica gutturalis	4
Bird	Olive-Backed Oriole	Oriolus sagittatus	1
Bird	Grey Shrike-Thrush	<i>Colluricincla harmonica</i>	3
	5		

Taxon	Common name	Scientific name	No. records
Bird	Striated Pardalote	Pardalotus striatus	5
Bird	Hooded Robin	Melanodryas cucullata	4
Bird	Jacky Winter	Microeca fascinans	7
Bird	Chestnut-Crowned Babbler	Pomatostomus ruficeps	2
Bird	Grey-Crowned Babbler	Pomatostomus temporalis	7
Bird	Spotted Bowerbird	Ptilonorhynchus maculatus	4
Bird	Grey Fantail	Rhipidura albiscapa albiscapa	2
Bird	New Zealand Fantail	Rhipidura fuliginosa	1
Bird	Willie Wagtail	Rhipidura leucophrys	12
Bird	Australasian Grebe	Tachybaptus novaehollandiae	1
Bird	Sulphur-Crested Cockatoo	Cacatua galerita	2
Bird	Galah	Eolophus roseicapillus	19
Bird	Cockatiel	Nymphicus hollandicus	15
Bird	Red-Winged Parrot	Aprosmictus erythropterus	7
Bird	Australian Ringneck	Barnardius zonarius	4
Bird	Port Lincoln ringneck	Barnardius zonarius barnardi	6
Bird	Budgerigar	Melopsittacus undulatus	2
Bird	Bluebonnet	Northiella haematogaster	13
Bird	Superb parrot (VU EPBCA, NSW)	Polytelis swainsonii	59
Bird	Red-Rumped Parrot	Psephotus haematonotus	10
Bird	Mulga Parrot	Psephotus varius	2
Bird	Southern Boobook	Ninox novaeseelandiae	1
Bird	Emu	Dromaius novaehollandiae	15
Bird	Little Button-Quail	Turnix velox	1
Reptile	Burns' Dragon	Amphibolurus burnsi	3
Reptile	Nobbi Dragon	Diporiphora nobbi	1
Reptile	Bearded Dragon	Pogona barbata	6
Reptile	Tessellated Gecko	Diplodactylus tessellatus	6
Reptile	King Brown Snake	Pseudechis australis	1
Reptile	Curl Snake	Suta suta	1
Reptile	Tree Dtella	Gehyra variegata	3
Reptile	Bynoe's Gecko	Heteronotia binoei	4
Reptile	Tree Skink	Egernia striolata	4
Reptile	South-Eastern Morethia Skink	Morethia boulengeri	4
Reptile	Red-Tailed Soil-Crevice Skink	Proablepharus kinghorni	1
Reptile	Lace Monitor	Varanus varius	1
Frog	Striped Burrowing Frog	Cyclorana alboguttata	1
Frog	Green Tree Frog	Litoria caerulea	4
Frog	Peron's Tree Frog	Litoria peronii	1
Frog	Little Red Tree Frog	Litoria rubella	3
Frog	Crucifix Frog	Notaden bennettii	1
Fish	Golden Perch	Macquaria ambigua	2

TABLE A3.2: All native plant species with occurrences in the study area other than those in Table 2. Source: Atlas of Living Australia

Common name	Scientific name	No. records
Slender Celery	Cyclospermum leptophyllum	1
Australian Carrot	Daucus glochidiatus	2
Darling lily	Crinum flaccidum	1
Native Onion	Bulbine bulbosa	1
Variable Daisy	Brachyscome ciliaris var. subintegrifolia	1
	Brachyscome dentata	4
	Calotis cuneifolia	1
Bur Daisy	Calotis lappulacea	2
Boar Thistle	Cirsium vulgare	5
	Erigeron sumatrensis	1
	Leiocarpa leptolepis	2
	Pterocaulon redolens	1
	Rhodanthe floribunda	2
	Vittadinia dissecta var. hirta	1
	Vittadinia pterochaeta	2
	Lobelia concolor	3
	Goodenia fascicularis	4
	Capparis lasiantha	2
	Trianthema triquetrum	2
Lesser Joyweed	Alternanthera denticulata	3
	Amaranthus macrocarpus	1
	Amaranthus macrocarpus var. pallidus	1
	Stellaria angustifolia	1
	Atriplex semibaccata	2
	Chenopodium desertorum subsp. anidiophyllum	1
	Chenopodium nitrariaceum	1
	Einadia hastata	1
	Einadia nutans	8
	Einadia nutans subsp. nutans	1
	Einadia polygonoides	1
	Enchylaena tomentosa	1
	Rhagodia spinescens	2
Goathead Burr	Sclerolaena bicornis	2
	Sclerolaena birchii	4
Redburr	Sclerolaena calcarata	1
	Sclerolaena diacantha	2
	Sclerolaena muricata	5
	Sclerolaena muricata var. muricata	2
	Sclerolaena muricata var. semiglabra	1
	Sclerolaena muricata var. villosa	1
	Sclerolaena stelligera	1
	Boerhavia dominii	6

Common name	Scientific name	No. records
	Duma florulenta	2
	Rumex tenax	4
Purslane	Portulaca oleracea	8
Silver Wattle	Acacia neriifolia	1
	Acacia stenophylla	3
	Cullen tenax	2
	<i>Glycine tabacina</i>	1
	Neptunia gracilis f. gracilis	2
	Sesbania cannabina var. cannabina	4
	Vachellia farnesiana	5
Belah	Casuarina cristata	3
	Parsonsia eucalyptophylla	1
	Brunoniella australis	1
	Rostellularia adscendens var. adscendens	1
	Ajuga australis	2
	Plantago debilis	1
	Eremophila bignoniiflora	2
Winter Apple	Eremophila debilis	2
	Eremophila mitchellii	3
	Euphorbia drummondii	3
	' Phyllanthus virgatus	1
	Sida corrugata	1
	Sida fibulifera	1
Narrow-Leaf Sida	Sida trichopoda	1
	Eucalyptus coolabah	7
	Eucalyptus largiflorens	6
	Eucalyptus populnea	2
	Oxalis chnoodes	1
Woody-Root Oxalis	Oxalis perennans	8
	Callitris glaucophylla	1
	Cyperus bifax	2
	Cyperus concinnus	2
	Cyperus gracilis	1
	Juncus subsecundus	2
White Speargrass	Aristida leptopoda	
	Astrebla elymoides	1
Curly Mitchell Grass	Astrebla lappacea	1
Barley Mitchell Grass	Astrebla pectinata	3
Red Grass, Redleg Grass, Pitted	Bothriochloa decipiens var. decipiens	1
Bluegrass Windmill Grass	Chloris truncata	2
		2
Button Grass	Dactyloctenium radulans	1
Queensland Bluegrass	Dichanthium sericeum	3

Silky Umbrella-grassDigitaria ammophila1Cotton Panic GrassDigitaria brownii3Spider GrassDigitaria divaricatissima1Awnless Barnyard GrassEchinochloa colona2Purple LovegrassEragrostis lacunaria1Neverfail GrassEragrostis setifolia2Cup GrassEriochloa crebra2Early Spring GrassEriochloa pseudoacrotricha1New Zealand Wind GrassIseilema vaginiflorum1New Zealand Wind GrassLachnagrostis filiformis2Native MilletPanicum decompositum4Pargo GrassPaspalidium aversum2Knottybutt GrassSporobolus caroli4Orass, Sporobolus caroli42Summer GrassSporobolus caroli4Green Summer GrassUrochloa subquadripara2Sumplejack, Vine TreeVentilago viminalis1Green Summer GrassAmyema miquelii6WilgaGeijera parviflora3Western Rosewood, BonareeAlezyn roleifolius6WitewoodAtalaya hemiglauca1QuenaSolanum esuriale4QuenaSolanum esuriale1QuenaSolanum esuriale4	Common name	Scientific name	No. records
Spider GrassDigitaria divaricatissima1Awnless Barnyard GrassEchinochloa colona2Enteropogon acicularis5Purple LovegrassEragrostis lacunaria1Neverfail GrassEragrostis lacunaria2Cup GrassEriochloa crebra2Early Spring GrassEriochloa pseudoacrotricha1Red Flinders GrassIseilema vaginiflorum1New Zealand Wind GrassLachnagrostis filiformis2Native MilletPanicum decompositum4Paspalidium aversum2Knottybutt GrassPaspalidium constrictum3Warrego GrassSporobolus caroli4Slender Rat's Tail GrassSporobolus caroli4Slender Rat's Tail GrassUrochloa subquadripara2Swamp ButtercupRanuculus undosus2Supplejack, Vine TreeVentilago viminalis1Common NardooMarsilea drummondii4MisletoeAmyema miquelii6WilgaGeijera parviflora3Western Rosewood, BonareeAlectryon oleifolius6WhitewoodAtalaya hemiglauca1Dodonaea peduncularis2Blushing BindweedConvolvulus erubescens2Polymeria longifolia1	Silky Umbrella-grass	Digitaria ammophila	1
Awnless Barnyard GrassEchinochloa colona2Enteropogon acicularis5Purple LovegrassEragrostis lacunaria1Neverfail GrassEragrostis setifolia2Cup GrassEriochloa crebra2Early Spring GrassEriochloa pseudoacrotricha1Red Flinders GrassIseilema vaginiflorum1New Zealand Wind GrassLachnagrostis filiformis2Native MilletPanicum decompositum4Paspalidium aversum2Knottybutt GrassPaspalidium constrictum3Warrego GrassPaspalidium jubiflorum7Fairy GrassSporobolus caroli4Slender Rat's Tail GrassSporobolus caroli4Slender Rat's Tail GrassSporobolus clongatus1Green Summer GrassUrochloa subquadripara2Swamp ButtercupRanunculus undosus2Supplejack, Vine TreeVentilago viminalis1Common NardooMarislea drummondii4MisletoeArnyema miquelii6WilgaGeijera parviflora3Western Rosewood, BonareeAlectryon oleifolius6WhitewoodAtalaya hemiglauca1Dodonaea peduncularis2Blushing BindweedConvolvulus erubescens2Polymeria longifolia1	Cotton Panic Grass	Digitaria brownii	3
Enteropogon acicularis5Purple LovegrassEragrostis lacunaria1Neverfail GrassEragrostis setifolia2Cup GrassEriochloa crebra2Early Spring GrassEriochloa pseudoacrotricha1Red Flinders GrassIseilema vaginiflorum1New Zealand Wind GrassLachnagrostis filiformis2Native MilletPanicum decompositum4Paspalidium aversum2Knottybutt GrassPaspalidium constrictum3Warrego GrassPaspalidium jubiflorum7Fairy GrassSporobolus caroli4Slender Rat's Tail GrassSporobolus caroli4Slender Rat's Tail GrassUrochloa subquadripara2Swamp ButtercupRanunculus undosus2Supplejack, Vine TreeVentilago viminalis1Common NardooMarsilea drummondii4MisletoeAmyema miquelii6WilgaGeijera parviflora3Western Rosewood, BonareeAlectryon oleifolius6WhitewoodAtalaya hemiglauca1Dodonaea peduncularis2Blushing BindweedConvolvulus erubescens2Polymeria longifolia1	Spider Grass	Digitaria divaricatissima	1
Purple LovegrassEragrostis lacunaria1Neverfail GrassEragrostis setifolia2Cup GrassEriochloa crebra2Early Spring GrassEriochloa pseudoacrotricha1Red Flinders GrassIseilema vaginiflorum1New Zealand Wind GrassLachnagrostis filiformis2Native MilletPanicum decompositum4Paspalidium aversum2Knottybutt GrassPaspalidium constrictum3Warrego GrassPaspalidium jubiflorum7Fairy GrassSporobolus caroli4Slender Rat's Tail GrassSporobolus caroli4Green Summer GrassUrochloa subquadripara2Swamp ButtercupRanunculus undosus2Supplejack, Vine TreeVentilago viminalis1Common NardooMarsilea drummondii4MisletoeAmyema miquelii6WilgaGeijera parviflora3Western Rosewood, BonareeAlectryon oleifolius6WhitewoodAtalaya hemiglauca1Dodonaea peduncularis2Blushing BindweedConvolvulus erubescens2Polymeria longifolia1	Awnless Barnyard Grass	Echinochloa colona	2
Neverfail GrassEragrostis setifolia2Cup GrassEriochloa crebra2Early Spring GrassEriochloa pseudoacrotricha1Red Flinders GrassIseilema vaginiflorum1New Zealand Wind GrassLachnagrostis filiformis2Native MilletPanicum decompositum4Paspalidium aversum2Knottybutt GrassPaspalidium constrictum3Warrego GrassPaspalidium constrictum3Warrego GrassSporobolus caroli4Slender Rat's Tail GrassSporobolus caroli4Green Summer GrassUrochloa subquadripara2Swamp ButtercupRanunculus undosus2Supplejack, Vine TreeVentilago viminalis1Common NardooMarsilea drummondii4MisletoeAmyema miquelii6WilgaGeijera parviflora3Western Rosewood, BonareeAlectryon oleifolius6WhitewoodAtalaya hemiglauca1Dodonaea peduncularis2Blushing BindweedConvolvulus erubescens2Polymeria longifolia1		Enteropogon acicularis	5
Cup GrassEriochloa crebra2Early Spring GrassEriochloa pseudoacrotricha1Red Flinders GrassIseilema vaginiflorum1New Zealand Wind GrassLachnagrostis filiformis2Native MilletPanicum decompositum4Paspalidium aversum2Knottybutt GrassPaspalidium constrictum3Warrego GrassPaspalidium constrictum3Warrego GrassPaspalidium constrictum4Slender Rat's Tail GrassSporobolus caroli4Green Summer GrassUrochloa subquadripara2Swamp ButtercupRanunculus undosus2Supplejack, Vine TreeVentilago viminalis1Common NardooMarsilea drummondii4MisletoeAmyema miquelii6WilgaGeijera parviflora3Western Rosewood, BonareeAlectryon oleifolius6WhitewoodAtalaya hemiglauca1Dodonaea peduncularis22Blushing BindweedConvolvulus erubescens2Polymeria longifolia11	Purple Lovegrass	Eragrostis lacunaria	1
Early Spring GrassEriochloa pseudoacrotricha1Red Flinders GrassIseilema vaginiflorum1New Zealand Wind GrassLachnagrostis filiformis2Native MilletPanicum decompositum4Paspalidium aversum2Knottybutt GrassPaspalidium constrictum3Warrego GrassPaspalidium jubiflorum7Fairy Grass, Yakka GrassSporobolus caroli4Slender Rat's Tail GrassSporobolus caroli4Green Summer GrassUrochloa subquadripara2Swamp ButtercupRanunculus undosus2Supplejack, Vine TreeVentilago viminalis1Common NardooMarsilea drummondii4MisletoeAmyema miquelii6WilgaGeijera parviflora3Western Rosewood, BonareeAlectryon oleifolius6WhitewoodAtalaya hemiglauca1Dodonaea peduncularis2Blushing BindweedConvolvulus erubescens2Polymeria longifolia1	Neverfail Grass	Eragrostis setifolia	2
Red Flinders GrassIseilema vaginiflorum1New Zealand Wind GrassLachnagrostis filiformis2Native MilletPanicum decompositum4Paspalidium aversum2Knottybutt GrassPaspalidium constrictum3Warrego GrassPaspalidium jubiflorum7Fairy Grass, Yakka GrassSporobolus caroli4Slender Rat's Tail GrassSporobolus caroli4Green Summer GrassUrochloa subquadripara2Swamp ButtercupRanunculus undosus2Supplejack, Vine TreeVentilago viminalis1Common NardooMarsilea drummondii4MisletoeArnyema miquelii6WilgaGeijera parviflora3Western Rosewood, BonareeAlectryon oleifolius6WhitewoodAtalaya hemiglauca1Dodonaea peduncularis2Blushing BindweedConvolvulus erubescens2Polymeria longifolia1	Cup Grass	Eriochloa crebra	2
New Zealand Wind GrassLachnagrostis filiformis2Native MilletPanicum decompositum4Paspalidium aversum2Knottybutt GrassPaspalidium constrictum3Warrego GrassPaspalidium jubiflorum7Fairy Grass, Yakka GrassSporobolus caroli4Slender Rat's Tail GrassSporobolus caroli4Green Summer GrassUrochloa subquadripara2Swamp ButtercupRanunculus undosus2Supplejack, Vine TreeVentilago viminalis1Common NardooMarsilea drummondii4MisletoeAmyema miquelii6WilgaGeijera parviflora3Western Rosewood, BonareeAlectryon oleifolius6WhitewoodAtalaya hemiglauca1Dodonaea peduncularis2Blushing BindweedConvolvulus erubescens2Polymeria longifolia1	Early Spring Grass	Eriochloa pseudoacrotricha	1
Native MilletPanicum decompositum4Paspalidium aversum2Knottybutt GrassPaspalidium constrictum3Warrego GrassPaspalidium jubiflorum7Fairy Grass, Yakka GrassSporobolus caroli4Slender Rat's Tail GrassSporobolus elongatus1Green Summer GrassUrochloa subquadripara2Swamp ButtercupRanunculus undosus2Supplejack, Vine TreeVentilago viminalis1Common NardooMarsilea drummondii4MisletoeAmyema miquelii6WilgaGeijera parviflora3Western Rosewood, BonareeAlectryon oleifolius6WhitewoodAtalaya hemiglauca1Dodonaea peduncularis2Blushing BindweedConvolvulus erubescens2InterventionIntervention1	Red Flinders Grass	Iseilema vaginiflorum	1
Paspalidium aversum2Knottybutt GrassPaspalidium constrictum3Warrego GrassPaspalidium jubiflorum7Fairy Grass, Yakka GrassSporobolus caroli4Slender Rat's Tail GrassSporobolus elongatus1Green Summer GrassUrochloa subquadripara2Swamp ButtercupRanunculus undosus2Supplejack, Vine TreeVentilago viminalis1Common NardooMarsilea drummondii4MisletoeAmyema miquelii6WilgaGeijera parviflora3Western Rosewood, BonareeAlectryon oleifolius6WhitewoodAtalaya hemiglauca1Dodonaea peduncularis2Blushing BindweedConvolvulus erubescens2Polymeria longifolia1	New Zealand Wind Grass	Lachnagrostis filiformis	2
Knottybutt GrassPaspalidium constrictum3Warrego GrassPaspalidium jubiflorum7Fairy Grass, Yakka GrassSporobolus caroli4Slender Rat's Tail GrassSporobolus elongatus1Green Summer GrassUrochloa subquadripara2Swamp ButtercupRanunculus undosus2Supplejack, Vine TreeVentilago viminalis1Common NardooMarsilea drummondii4MisletoeArnyema miquelii6WilgaGeijera parviflora3Western Rosewood, BonareeAlectryon oleifolius6WhitewoodAtalaya hemiglauca1Dodonaea peduncularis2Blushing BindweedConvolvulus erubescens2Polymeria longifolia1	Native Millet	Panicum decompositum	4
Warrego GrassPaspalidium jubiflorum7Fairy Grass, Yakka GrassSporobolus caroli4Slender Rat's Tail GrassSporobolus elongatus1Green Summer GrassUrochloa subquadripara2Swamp ButtercupRanunculus undosus2Supplejack, Vine TreeVentilago viminalis1Common NardooMarsilea drummondii4MisletoeAmyema miquelii6WilgaGeijera parviflora3Western Rosewood, BonareeAlectryon oleifolius6WhitewoodAtalaya hemiglauca1Dodonaea peduncularis2Blushing BindweedConvolvulus erubescens2		Paspalidium aversum	2
Fairy Grass, Yakka GrassSporobolus caroli4Slender Rat's Tail GrassSporobolus elongatus1Green Summer GrassUrochloa subquadripara2Swamp ButtercupRanunculus undosus2Supplejack, Vine TreeVentilago viminalis1Common NardooMarsilea drummondii4MisletoeAmyema miquelii6WilgaGeijera parviflora3Western Rosewood, BonareeAlectryon oleifolius6WhitewoodAtalaya hemiglauca1Dodonaea peduncularis22Blushing BindweedConvolvulus erubescens2	Knottybutt Grass	Paspalidium constrictum	3
Slender Rat's Tail GrassSporobolus elongatus1Green Summer GrassUrochloa subquadripara2Swamp ButtercupRanunculus undosus2Supplejack, Vine TreeVentilago viminalis1Common NardooMarsilea drummondii4MisletoeAmyema miquelii6WilgaGeijera parviflora3Western Rosewood, BonareeAlectryon oleifolius6WhitewoodAtalaya hemiglauca1Dodonaea peduncularis2Blushing BindweedConvolvulus erubescens2Polymeria longifolia1	Warrego Grass	Paspalidium jubiflorum	7
Green Summer GrassUrochloa subquadripara2Swamp ButtercupRanunculus undosus2Supplejack, Vine TreeVentilago viminalis1Common NardooMarsilea drummondii4MisletoeAmyema miquelii6WilgaGeijera parviflora3Western Rosewood, BonareeAlectryon oleifolius6WhitewoodAtalaya hemiglauca1Dodonaea peduncularis2Blushing BindweedConvolvulus erubescens2Polymeria longifolia1	Fairy Grass, Yakka Grass	Sporobolus caroli	4
Swamp ButtercupRanunculus undosus2Supplejack, Vine TreeVentilago viminalis1Common NardooMarsilea drummondii4MisletoeAmyema miquelii6WilgaGeijera parviflora3Western Rosewood, BonareeAlectryon oleifolius6WhitewoodAtalaya hemiglauca1Dodonaea peduncularis2Blushing BindweedConvolvulus erubescens2Polymeria longifolia1	Slender Rat's Tail Grass	Sporobolus elongatus	1
Supplejack, Vine TreeVentilago viminalis1Common NardooMarsilea drummondii4MisletoeAmyema miquelii6WilgaGeijera parviflora3Western Rosewood, BonareeAlectryon oleifolius6WhitewoodAtalaya hemiglauca1Dodonaea peduncularis2Blushing BindweedConvolvulus erubescens2Polymeria longifolia1	Green Summer Grass	Urochloa subquadripara	2
Common NardooMarsilea drummondii4MisletoeAmyema miquelii6WilgaGeijera parviflora3Western Rosewood, BonareeAlectryon oleifolius6WhitewoodAtalaya hemiglauca1Dodonaea peduncularis2Blushing BindweedConvolvulus erubescens2Polymeria longifolia1	Swamp Buttercup	Ranunculus undosus	2
MisletoeAmyema miquelii6WilgaGeijera parviflora3Western Rosewood, BonareeAlectryon oleifolius6WhitewoodAtalaya hemiglauca1Dodonaea peduncularis2Blushing BindweedConvolvulus erubescens2Polymeria longifolia1	Supplejack, Vine Tree	Ventilago viminalis	1
WilgaGeijera parviflora3Western Rosewood, BonareeAlectryon oleifolius6WhitewoodAtalaya hemiglauca1Dodonaea peduncularis2Blushing BindweedConvolvulus erubescens2Polymeria longifolia1	Common Nardoo	Marsilea drummondii	4
Western Rosewood, BonareeAlectryon oleifolius6WhitewoodAtalaya hemiglauca1Dodonaea peduncularis2Blushing BindweedConvolvulus erubescens2Polymeria longifolia1	Misletoe	Amyema miquelii	6
WhitewoodAtalaya hemiglauca1Dodonaea peduncularis2Blushing BindweedConvolvulus erubescens2Polymeria longifolia1	Wilga	Geijera parviflora	3
Dodonaea peduncularis2Blushing BindweedConvolvulus erubescens2Polymeria longifolia1	Western Rosewood, Bonaree	Alectryon oleifolius	6
Blushing BindweedConvolvulus erubescens2Polymeria longifolia1	Whitewood	Atalaya hemiglauca	1
Polymeria longifolia 1		Dodonaea peduncularis	2
	Blushing Bindweed	Convolvulus erubescens	2
QuenaSolanum esuriale4		Polymeria longifolia	1
	Quena	Solanum esuriale	4

